BENGAL DISTRICT GAZETTEER.

B. VOLUME.

NOAKHALI DISTRICT.

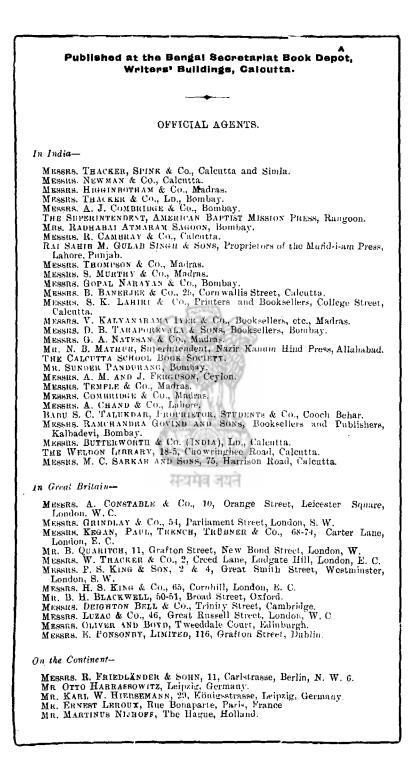




CALCUTTA :

THE BENGAL SECRETARIAT BOOK DEPOT.

1914.



CONTENTS.

TABLE.	SUBJECT.	PAGE
1Monthly a	nd Annual Average Rainfall	. 1
II.—Area and	Population .	2
IIIPopulation	of Towns	. 3
IVReligion in	n 1911	4
V.—Caste, Tri	be or Race	. 5
VIVital Stati	stics	6
VIIPart II	Density, Water-supply and Crops	7
Part II	Agricultural Statistics of 1911-1912	8
VIII.—Prices in se	ers per rupee	9
IX.—Daily Wage	ся	10
X.—Criminal Ju	istice .	11
XIWork of th	e Criminal Courts	12
XIICivil Justice		13
XIIIFinance .	TELETISTICS.	14
XIVLand Rever	me	15
XVExcise .	A LANGE AND A L	16
XV1Stamps .	等用 导致成 导	17
XVII.—Income-tax	ARA ARE	18
XVIIIDistrict Boa		19
XIX.—Municipaliti		21
	Strength of Police in 1911.	21
XXIShowing the	e Thanas and the Police-stations included	
in each]	Chana and the number of Chaukidars and	
Dafadars	in each Police-station in 1911	22
XXII.—Jails		22
XXIII.—Education (N	Number and Proportion of Literates)	23
XXIV Ditto (N	Number of Institutions and Scholars) .	24
XXV.— Ditto (H	Public Institutions and Scholars in	
1910-11)		26
XXVIDispensaries		27
XXVIIVaccination	· · · · · · ·	28
XXVIIIRailway Stat	tions	28
	nd Post Offices	29
XXX.—Roads and B		30
XXXI.—Factories, M		39
XXXII.—Polymetrical	Table of Distances	40

RAINFALL.
AVERAGE
ANNUAL
AND
IMONTHLY
TABLE

(Compiled from the Meteorological and Rainfall Tables of Bengal published in the "Calcutta Gazette.")

5 6 7 8 9 10 11 13 5°01 11°07 23°37 24°31 26°61 16°86 7°60 1°64 5°00 10°81 22°54 24°66 24°70 13°93 6°59 2°16 5°00 10°81 22°54 29°55 28°23 18°32 9°13 1°84 4°77 10°85 29°55 28°23 18°32 9°13 1°83 4°38 9°63 16°94 17'03 17°63 11°85 5°13 1°83 4°38 9°63 16°94 17'03 12°63 13°99 6°87 1°97 6°53 10°20 13°55 29°63 38°71 13°99 6°87 1°97 6°53 10°46 21°56 26°61 16°54 9°13 2°38 6°53 10°46 21°56 26°64 16°74 9°13 2°38 6°59 10°46 20°56 20°54 20°54 16°75 2°36 6°56 10°46 20°56 20°54 16°74 7°50 1°37 6°58 10°46 20°56 20°54 16°74 7°50 1°37	January.	February.	March.	April	May.	June.	July.	August,	September.	October.		November. December.	Total.
5'01 11'07 23'37 24'31 26'61 16'86 7'60 5'90 10'81 22'54 24'86 24'70 13'99 6'89 4'77 10'85 22'54 29'55 29'55 29'55 9'13 4'77 10'85 22'54 29'55 29'55 29'53 18'32 5'13 4'78 10'85 22'54 29'55 29'55 29'53 18'32 5'13 4'38 9'83 16'84 17'03 17'03 13'93 5'59 4'38 9'83 16'84 17'03 13'93 5'59 5'35 10'20 13'35 2.5'93 25'93 13'99 5'35 10'46 21'36 25'93 18'47 6'9'13 6'93 10'32 19'05 20'16 20'34 14'74 6'96 5'85 10'48 20'55 20'34 20'56 15'47 7'60	~~~~~~~~~~~~~~~~~~~~~~~~~~~~~~~~~~~~~~~			6	9	E	×	<i>σ</i> ,	10	=	12	13	14
5°90 10°81 22°54 24°66 24°70 13°99 6°89 4.77 10°85 22°54 29°55 28°23 18°32 9°13 4.78 9°63 16°84 17°08 17°62 11°68 5°9 4.38 9°63 16°84 17°08 17°62 11°68 5°9 5°55 10°20 18°55 25°63 25°61 18°54 9°13 5°35 10°46 21°36 25°63 25°61 18°54 9°13 6°59 10°32 19°05 20°16 20°34 14°74 6°36 6°56 10°48 20°46 20°34 14°74 6°36 6°56 10°48 20°46 20°34 14°74 6°36	1.03			10.2	10.11	23.37	24.31	26.61	16'86	09.2	164	0~18	62.IEI
4.77 10%5 22,54 20°65 28'23 18'32 9'13 4.38 9'63 16'84 17'03 12'82 11'88 5'59 5'63 10'20 13'95 25'63 25'71 13'93 5'59 5'35 10'46 21'36 25'03 25'71 13'93 5'87 6'63 10'46 21'36 25'03 25'61 18'54 9'13 6'63 10'32 19'05 20'16 20'34 14'74 6'96 6'64 10'32 10'36 20'16 20'34 14'74 6'96 6'85 10'48 20'65 25'37 25'55 15'47 7'60	1.04 2.04	3.0		06.9	19.01	55.24	24.66	24.70	56. 21	63.9	3.15	95-0	116 67
4"38 9"63 16"84 17"03 17"82 11"88 5"5"0 5"63 10"20 13"35 25"63 25"71 13"99 6"87 5"35 10"46 21"36 26"06 26"61 18"54 9"13 6"89 10"32 19"05 20"16 20"34 14"74 6"96 5"85 10"48 20"55 20"16 20"34 14"74 6"96 5"85 10"48 20"55 20"16 20"34 14"74 6"96	0.95 2.40	2.40		4.77	10.85	22,54	29.65	28.23	18.32	9-13	1.83	19.0	129-43
10°20 18°35 25'63 23'71 13'90 6'87 10°46 21'36 26'06 26'61 16'54 9'13 10°46 21'36 26'06 26'61 16'54 9'13 10°46 21'36 20'16 20'34 14'74 6'96 10°48 20'16 20'34 14'74 5'96 10°48 20'16 20'34 14'74 5'96	1.13 3.04	3.04		4 38	8-63	16°84	20.21	12-82	88.11	63.9	1.07	0.24	82.68
10-46 21-36 26-06 25-61 18-54 9-13 10-32 19-05 20-16 20-34 14-74 6-96 10-48 20-56 20-32 14-74 6-96 10-48 20-56 25-91 25-85 15-47 7-50	0.83	5.53		8.63	10.20	13.85	55.63	23.71	86.21	28.9	1.87	22. 0	113-32
10-32 19-05 20-16 20-34 14-74 6-96 10-48 20-56 16-96 1	18.1 28.0	1.87		5*35	310.46	21.36	26-06	25.61	18-54	6-13	2.38	28-0	122.17
10-48 50-65 53-56 15-50	1-03	1-98		69. 9	10.32	19-05	20-16	20.34	14-74	96.9	1.26	21.0	103-28
	0.98 2-61	19.3	1	5:85	10-48	50.02 50.02	16.23	23-86	15.4L	7-60	174	0.38	113-85

NOAKHALI DISTRICT.

POPULATION.
AND
II.—Area
TABLE

(Compiled from Census Imperial Table I and Census Provincial Table I of 1911.)

	A rea in	NUMBE	NUMBER OF-	POPUL.	POPULATION IN 1911.	1911.	T don		Number of	Number of persons	TOTAL PREV	TOTAL POPULATION AT PREVIOUS CENSUSES.	ION AT USES.	Percentage of
-		Towns,	Villages.	Total.	Male.	Female.			occupied bouses.	per square mile	1881.	1891.	1901.	variation, 1901-1911.
-	8	m	4	ъ	9	2	æ		10	11	12	13	14	15
DISTRICT TOPAL	1,644	1	2,725	1,302,090	645,898	\$56,192	600'1	1,295,081	230,044	792	820,772	1,009,693	1,009,693 1,141,728	+ 14.02
Sadar Subditition	1,301	I	2,056	122'196	480,644	480,885	R00'1	954,518	164,925	739	578,797	719,163	822,891	+ 16-85
Sudharam (Noakhad)	309		442	194.695	95,448	99,247	1,009	187,686	35,727	630	143,039	169,504	176,110	+ 10.55
Lakbaipar	212	;	488	204,398	104,028	100,370		204,398	35,131	964	113,321	139,996	166,526	+ 22.74
Begamganj	220	:	547	224,046	110,976	113,070	:	224,046	36,345	1,018	128,933	159,946	190,065	+ 17•88
:	117	:	419	143,131	71,745	71,386	÷	143,131	23,107	1,223	80,742	59,360	119,673	+ 19.60
:	258	i	93	119,652	58,808	60,844	ł	119,652	21,161	464	72,467	101,011	115,127	+ 3.93
:	185	i	67	75,605	39,639	35,966	:	75,605	13,458	409	40,295	49,346	55,390	+ 36-50
Fent Subdivision	343	:	699	340,563	165,254	175,309	:	340,563	65,115	665	541,975	290,530	318,837	<i>[8.9</i> +
Chhagalnaia	131	;	240	138,292	66,544	71,748	ł	138,292	28,618	1,056	109,278	124,288	135,316	+ 2.20
:	212	;	429	202,271	98,710	103,561	:	202,271	36,497	964	132,697	166,242	183,521	+ 10-22

 $\mathbf{2}$

TABLE IIIPOPULATION OF TOWNS.	Comviled from Census Imperial Table IV of 1911)
[₽0	Census
TABLE III	(Compiled from

19	
of 19	
AI	
Table	
Imperial	
Census	
from	
(Comviled]	

The second			PERSONS.					MALES.					FEMALES.		
-e4 407	1872.	1881.	1891.	1901.	.1161	1872.	1872. 1861.	1891.	1901.	1911.	1872.	1881,	1691.	1901.	1911.
r 4	61	m	4	ıa	ø	F-		9	10	n	18	ŝ	1	5 1 2	91
Noskhali	. 4,681	5,124	5.479	6,520	7,009	3,017	3,410	3,569	4,303	4,366	1,604	1,714	1,920	2,217	2,643
		_		_					Citer -						

										RELIGION.	•NOI		
SUBDIVISION AND	TuA	LUANA.		Polic	Police-station.		! 	Total.	Hindu.	Musalman.	Animist.	Obristian.	Others.
-		Į			67			 m	47	¢.	<u>ب</u>	t-	5 6
DISTRICT TOTAL		:	:			÷.		1,302,090	303,246	1,000,653	;	743	448
Sadar Subdictuson	:	;	:			त्यमे	-	961,527	\$76,973	753,475	;	743	336
Nonkhall or Sudhayam	Ę	;	:	-	1	व ज		134,695	36,834	157,139	1	687	35
				Sudharam Companyganj	::		11	142,726	26,588 10,246	115,417 41,722	11	686 1	58 11
Lakhuriput Begamganj Ramganj Sandip			1111					204,398 224,046 143,131 119,652	37,370 53,702 33,229 31,673	166,940 170,109 109,884 87,968	1111	10 T 8	234 234 12
				Sandip Siddi	11			93,754 25,898	20,707	73,034 14,932	::	-	18
Hatiya	;	:	;					75,605	14,165	61,437	ł	673	ł
Peni Subdivinion	÷	:	:		I			340,663	93, 273	247,178	i	i	311
Chhagalpaía Fení	11	::	::					138,292 202,271	45,939 47,334	92,351 154,827	11		8 110

TABLE IV.-RELIGION IN 1911.

(Compiled from the Census Prvincial Table 11 of 1911.)

STATISTICAL TABLES.

RACE.
OR
TRIBE
VCASTE,
TABLE V

(Compiled from the Compilation Register for Census Imperial Table XIII of 1911.)

Caste, Tribe or Race,				-1	NAME OF THANA.	Α.			
than 25 ,000.	Sudharan (Noakhali).	Lakhipur.	Begamganj.	Ramganj.	Sandip.	Hatya.	Chhagalua.	Feni,	Total
1	ro'	67		10	6	~	00	6	P
Ħindu.			सय			5			
Jogi	3 ,808	5,953	12,358	6,830	3,699	1,861	7,250	9,679	53,237
Kaibartta	3,615	2,602	1,552	689	10,943	6,749	3,774	6,883	36,657
Kayasth	5,079	5,655	8,602	7,896	2,566	1,147	15,582	4,872	52,299
Nnmasndra	4,107	7,163	5 .752	1,229	3,662	264	1,790	4,100	28,067
L'utalman. Sheikh	I 6 6,922	165 196	169,279	109,884	87,143	61,300	148,04	154,244	983 , 488
		e Kaibartta inc	viudes 25,146 Chas	e Kaibartta Includes 26,146 Chaal Raibattas (Mahishyas) and 11.711 Jaliya Kaiharttaa	lisbyas) and 11.7	11 Jafiva Kaihar	ttas.		

NOAKHALI DISTRICT

Crit a micanico	COLLETION.
TA RLF	

(Compiled from the Santary Commissioner's Annual Reports.)

	All other causes.	13	90. 67	11.4	7. 30	68. F	4.80	98.7	05.5	4.85	91,9	99.5	¥9.¥	9.53	
,	Injuries.	12	09.	F9.	99.	£L.	¥2.	18.	.72	19.	12.	8 8	11.	69.	
ROM	Bowel complaints.	11	01.	90.	60.	2 I.	-22	03.	.53	98.	3 £.	01.	<i>91</i> .	80.	
DEATHS PER 1,000 FROM	Ferer,	10	24.92	26.40	23-22	55.49	14.22	19-74	20.33	22-00	19.62	20.86	23.35	16.40	
DEATES !	Small-pox.	6		-01	10.	100.	•08	35	57 .	ġ	10	600.	•126	¥0.	
	Cholera.	×	18-1	Fg.	26.	4-30	3.31	2.52	9.18	1.36	04.1	1.16	<i>79</i> 7 .	\$L.	
	Plague.	5			1	1		:	:	:	;	.03	£00.	E00.	
DEATRS.	Ratio rer 1,000.	g	33-19	32.43	15.65	32.55	31.64	31-30	31.73	62.65	37.65	27-57	33-66	61.22	
DEA	N umber.	ua.	37,805	37,038	33, ≰28	37,166	36,135	35,742	36,229	33,447	42,996	31,488	36,157	30,207	
HS.	Ratio per 1,000.	4	43.72	91.29	47.55	\$9.73	45.25	44.51	14.51	46-92	26.93	40.60	46 .18	43-32	
BIRTHS.	Namber.	m	49,917	60,626	54,298	56,784	599'19	50,825	50,823	63,581	52,448	46,357	52,733	56,4I0	
Popuistion	under Registra- tion.	61	1,141,728	1,141,728	1,141,728	1,141,728	1,141,728	1,141.728	1,141,728	1,141,728	1,141,728	1,141,728	1,141,728	1,302,050	
			:	;	:	:	;	:	;	:	:	:	:	!	_
			:	÷	:	;	:	:	ł	:	ŧ	:	-191	:	
	YEAR,	-	:	÷	ī	i	:	:	ŧ	:	Ŧ	:	1061 Jc	:	
			1061	1902	1903	1904	1905	1906	1907	1908	1909	0181	Average of 1901-1910	[16]	

STATISTICAL TABLES.

TABLE VII.-PART I-DENSITY, WATER-SUPPLY AND CROPS.

(Compiled from Subsidiary Table I of Chapter I of the Census Report of 1911.)

Mean density	PERCENT	AUE OF TOTAL AREA. PERCENTAGE OF CULTIVARLE AREA OF-	PERCENTAGE O AREA	F CULTIVABLE OF	Perceutage of		PERCENTAGE	OF GROSS CU	PERCENTAGE OF GROSS CULTIVATED AREA UNDER-	EA UNDER-
per square mile in 1911.	Culti vable.	Net cultivated.	Net cultivated.	Double eropped.	gross cultivated area which is irrigated.	normal.	Rice.	Jute.	Other food-crops.	Other non- food-crops,
	8	e	4	्रिहे जन्मव	9	7	×	თ	10	11
792	8.88	80 44 °:	96-1	क्षेत्र स्व		26.111	1.23	5.3	÷.	14.1

NOAKHALI DISTRICT.

					1
	1911-1912.	1911-1912.		1911-1912.	1912.
:	1,052,084		Current fallow	:	500
÷	:	Culturable waste other than fallow I,000	Net avea cropped during the year	1,015,200	,200
Norma'. Acres	1911-1912. Acres-	Normal. 1211-1912. Acres. Acres.	NAME OF CROP.	Normal. 1911-1912. Acres. Acres.	1912. Tes-
61	3	1			6
1,070,700	1,361,200	041 seeds 50.533 45,040	Föres 2	26,000 30,	30,800
Not avail- able.	346,000	Liuseed 28,700 23,100 713 or gingelly 13,000 14,100	Jate	26,000 30,	30,800
Not avail- able.	1 015,200	Bape aud mustard 8,100 8,100 Others 700 700	Orchards and parden produce \$	28,150 121	121.200
936,900	1,129,600	Conditments and spices 15.000	Miscellaneous crops	13,300 15	15,400
867,200	1,052,900	Sugar 900 1,000			001
89,700	76,700	Sugarcaue 500 700 Ottiers Not avail- 800	Non-food	6 - 000 . 6	9,000
		900e			

TABLE VII.-PART II-AGRICULTURAL STATISTICS OF 1911-1912.

8

(Compiled from information supplied by the District Officer.)

							DURING T	DURING THE LAST FORTNIGHT OF MARCU-	RTNIGRT OF	MARCU-			
NAME AND SUBDIVISION.	N.	Articia.		1903.	1904.	1905.	1906.	1907.	1908.	1309.	1910.	.1161	1912.
1		59			4	13	8	1	 	6	91	E	2
				SB. CH.	SR. CH.	ER. CH.	SR. CB.	SR. CH.	SR. CH.	SR. CH.	SR. CIL.	SR. CH.	SR. CH.
	(Wbeat	:	:	:	पेव	T			;	:	!	:	:
	Bice	:	:	15 3	14 0	15 0	80 ##	8	7 8	06	11 8	21 11	8 8
BADAR	{ Gram	ł	:	13 P	12 0	12 0	13 0	0 6	8 0	0 8	10 0	13 0	11 8
	Salt	:	:	06	13 0	13 0	15 0	14 0	20 0	20 0	50 O	0 08	16 0
											;		
	T W f108.	:	:	: :	: 9	: :	; a	a : t	: 0	8 1	12 0		-
FENT Y.	Gram	: :	: :										
	Salt	:	:	11 8	13 0	13 0	13 ()	13 0	18 0	20 0	20 0	16 0	16 0

NOAKHALI DISTRICT.

WAGES.
IX DAILY
TABLE

(Compiled from information supplied by the District Officer.)

Pon.				DURING	DURING THE LAST FORTNIGHT OF MARCH-	L'UIGHT OF 3	LARCH-			
	1903.	1904.	1905,	1906.	1907.	1908	1309.	1910.	1911.	1919.
1	şı	ŝ	4		9	6	~		10	=
	Rs. A. P.	Rs. A. P.	Rs A. P.	Rs. A. P.	Bs. A. P.			-		
Superior mason	0 12 0	0 12 0	0 12 0	0 12 0	0 6 0	0 10 0	Tes A. P.	Y	¥	Rs. A. P.
Common		080	0 8 0	0 8 0		3 00		żi s	2	-
superior carpenter	0 12 0	0120	0 12 0	0 12 0	0 12 0	- e	° 2	r ç	×	
Common .,		0 8 0	080	0 × 0	080	, a		ង ខ	29	0 12 0
Cooly	0 4 0	040	040	040		o w	c u		ac i	080
Woman	:	:	:	:		,	5	m n D	ന ന	0 9 0
1	0 2 0	0 2 0	0 2 0	0 2 0	0 2 0	0.8.0		. •	; '	:
Gharami	0 4 0	040	0 4 0	040	0 4 0		•	n 1	~	030
Superior blacksmith	0 12 0	0 12 0	0 12 0	0 13 0	0 12 0	• <u></u>	• •		°,	9
Common "	0 8 0	080	080	080	0 8 0	, α		N 3	1	12
						•			9 8 9	080

TABLE X.-CRIMINAL JUSTICE.

(Compiled from the High Court Returns.)

	1911.	18	78 10 11 11 11 11 12 12 12 13 14 14 18 13 14 14 14 14 14 14 14 14 14 14
	1910.	11	888 1 1 28 886 1 1 28 886 1 1 28 886 1 1 28 86 1 1 28 86 1 1 1 1 1 1 1 1 1 1 1 1 1 1 1 1 1 1 1
	1909.	9	121€ ° 0 2588 258 178 189 188 2888 288 288 288 288 288 288 288 28
Ļ	1908.	a	988 1111111111111111 1128 1138 1138 1138
IND OVER IT	1907.		830 311 1 2 2 2 2 2 2 2 2 2 2 2 2 2 2 2 2 2
PERSONS CONVICTED OR BOUND OVER IN-	130%	C. S.	100 100 100 100 100 100 100 100
OLANOO BNOS	1905.	8	590 61 61 110 110 111 110 1110 1110 1110
Pues	1904.	50	1, 1283 1600 1907 1917 1917 1917 1917 1917 1917 19
	1903.	4	1,1985 1,1985 1,114 1,14 1,14 1,14 1,14 1,14 1,14 1,
	1902.	~~~~~~~~~~~~~~~~~~~~~~~~~~~~~~~~~~~~~~~	247 247 247 250 250 250 250 250 250 250 250 250 250
	1061	ç1	1,130 1,130 1,131 1,131 1,131 1,131 1,131 1,131 1,131 1,131 1,131 1,131 1,131 1,130 1,130 1,130 1,130 1,130 1,130 1,130 1,130 1,130 1,130 1,130 1,130 1,130 1,130 1,130 1,130 1,130 1,130 1,130 1,130 1,130 1,130 1,130 1,130 1,130 1,130 1,130 1,130 1,130 1,130 1,130 1,130 1,130 1,130 1,130 1,130 1,130 1,130 1,130 1,130 1,130 1,130 1,130 1,130 1,130 1,130 1,130 1,130 1,130 1,130 1,131 1,131 1,131 1,131 1,131 1,131 1,131 1,131 1,131 1,131 1,131 1,131 1,131 1,131 1,131 1,131 1,131 1,131 1,131 1,131 1,131 1,131 1,131 1,131 1,131 1,131 1,131 1,131 1,131 1,131 1,131 1,131 1,131 1,131 1,131 1,131 1,131 1,131 1,131 1,131 1,131 1,131 1,131 1,131 1,131 1,131 1,131 1,131 1,131 1,131 1,131 1,131 1,131 1,131 1,131 1,131 1,131 1,131 1,131 1,131 1,131 1,131 1,131 1,131 1,131 1,131 1,131 1,131 1,131 1,131 1,131 1,131 1,131 1,131 1,131 1,131 1,131 1,131 1,131 1,131 1,131 1,131 1,131 1,131 1,131 1,131 1,131 1,131 1,131 1,131 1,131 1,131 1,131 1,131 1,131 1,131 1,131 1,131 1,131 1,131 1,131 1,131 1,131 1,131 1,131 1,131 1,131 1,131 1,131 1,131 1,131 1,131 1,131 1,131 1,131 1,131 1,131 1,131 1,131 1,131 1,131 1,131 1,131 1,131 1,131 1,131 1,131 1,131 1,131 1,131 1,131 1,131 1,131 1,131 1,131 1,131 1,131 1,131 1,131 1,131 1,131 1,131 1,131 1,131 1,131 1,131 1,131 1,131 1,131 1,131 1,131 1,131 1,131 1,131 1,131 1,131 1,131 1,131 1,131 1,131 1,131 1,131 1,131 1,131 1,131 1,131 1,131 1,131 1,131 1,131 1,131 1,131 1,131 1,131 1,131 1,131 1,131 1,131 1,131 1,131 1,131 1,131 1,131 1,131 1,131 1,131 1,131 1,131 1,131 1,131
	OFFESCE.	1	TOTAL

NOAKHALI DISTRICT.

COURTS.
CRIMINAL
OF THE
XIWORK
TABLE

Returns.)
C_{ourt}
High
the
from the
(Compiled

{ {		1901. 2 2 1 930	1 1902. 1 124 1 186	1903. 4 1.114	1904. 5 7 33	1905. 6 11 109	1906. 7 1.439	1907. 8 1,303	1908. 9 1,393	1909, 10 1,423	1910. 11 11 135	1911. 12 1,650
 Honorary Magnetores Bonorary Magnetores Bonorbas. Bonorbas. Number of persona tried by— Sessions Court Sessions Court Sipposidary Magnetores Honorary Magnetores 	រ រ រ រ រ រ រ រ រ រ រ រ រ រ រ រ រ រ រ	L 338 31	1,544 57 58	199 1.608 221	162 1,621 1,621 1,76	145 1,443 1,53	134 1,845 149	57 57 59 59 59	235 1,908 328	169 1,833 1,833 205	174 1872 1872	5 9 25.033 105

JUSTICE.
[CIVIL
XII
TABLE

(Compiled from the Annual Reports on the Administration of Civil Justice.)

			NUMBER	NUMBER OF SUITS DISPOSED OF-	RD 0F-		NUMBER UF AFI	NUMBER OF BY-
Y EAR.		UNDER TH.	UNDER THE ORDINARY PROCEDURE BY-	DURE BY-	UNDER THE SMALL CAUSE COURT PROCEDURE BY-	HE SMALL CAUSE COURT PROCEDURE BY-	Contraction	
	l	Munsifs.	Subordinate Judges.	District Judges.	Mupsifs.	Subordinate Judges.	Judges.	District Judges.
		74	m	4	Ja .	ف	E.	ض
ŧ	!	16,727	5	61	4,873	i	211	81
ŧ	:	15,857	ল	19	4.472	:	:	406
i	:	16,753	9	29	ă,381	:	5 3	234
:	:	15,873	32	16	5,687	:	350	405
:	:	15,679	36	13	6,688	;	329	559
:	:	17 016	43	13	7,056	ł	384	392
:	:	17,979	Ŧ	36	6,084	:	:	591
;	:	18,208	æ	26	6,509	ł	250	674
÷	1	14,423	46	25	5,668	33	350	936
;	:	19,652	93	14	5,890	162	456	811
:	:	18,370	65	à	6,606	463	438	282

NOAKHALI DISTRICT.

		.10-0081	1901-02.	1902-03.	1903-04.	1904-05.	1905-06.	1906-07.	1907-08.	1908-09.	1909-10.	1910-11.
		63	~	4	67L	9	ta	8	0	91	1]2
		Rš	Rs.	B.s.	Rā.	Rs.	Rs.	Rs.	Rs	Bs	Bs.	Rs.
TOTAL	i	12,90,027	13,26.943	12, 96, 190	13,89,811	13,84,012	13,51,153	14,72,401	14,99,184	16,01,414	15,23,516	15,88,567
Land Revenue	:	6,36,307	6,68,137	6.52.262	7,10,749	6,85.903	6.45,471	7,15,872	7,20,366	7,03,883	7,03,567	7,16,789
Stamps	i	4, 39, 569	4,39,929	4,24,274	4.54,351	4,41,635	4,49,634	5,02,635	5,25,062	5,40,398	5,45,879	5,99,541
Глсоте-tа≍	i	27,289	27,141	27,466	20.312	21,269	21,548	22.276	23,138	24,115	24.715	25,137
Excise	;	16,491	17,224	17,866	18,456	17,229	19,539	18,304	16,851	17,589	18,290	19,672
Opiuma	:	5,154	5,109	5,073	5,136	4,847	5,808	5,870	5.566	7,183	7,727	9,844
Other sources	:	451	2,084	4 472	3,942	9,096	262	341	379	704	404	337
Road and Public Work Cesses	;	1,57,355	1.59,804	1,57,236	1,69,181	1,96,330 *	2.01,283	2,07,071	2,07,422	2,07,542	2.22,934	2,17,247
Dâk Cess	;	1,411	7,515	7,541	7,684	7,643	7,588	32	-	h Abolished.	sd.	

TABLE XIII.-FINANCE.

14

			J.									
PARTICULARS.	·	10-0061	1901-02.	1902-03.	1903-04.	1904-05.	1905-06.	1906-07.	1907-08.	1908-09.	1909-10.	1940-11.
1				4		9	2	x	a,	10	п	12
T.AVD REVENCE.	-											
		-					~	•				
	:	1,546	1,545	1,545	1,544	1,544	1.546	1,645	1,545	1,545	1,545	1,545
	B	4,71,879	4,71,826	4,71,826	4,60,647	4,60,645	4,60,487	4,60,211	4,51,658	4,51.658	4,51,658	4,51,658
Current { Collection	:	4,60,593	4,60,301	4,59,772	4,60,308	4,60,117	4,53,142	4,50,109	4,51,211	4,51,540	4,50,991	4,51,034
Temporarily-settled Estates-				गमे			LO BLAN					
	;	46	47	60	49	47	đ۴	43	45	45	45	44
	Rs.	50,871	54,523	59,575	50,368	57,531	58,520	53,313	53,032	52,893	62 ,4 35	62,332
Current { Collection	 5 1	49,210	52,425	52,491	55,769	56,239	51,479	50.995	51,477	51,369	48,598	48,895
Bstates held directly by Government-	nent						\$					
Number	:	159	169	232	235	238	242	244	245	245	246	248
(Demand	Bs.	1,29,130	1,35,017	1,37,186	1,47,601	1,64,515	1,62,687	1,87,973	2,02,527	2,04,703	2,09,276	2,18,948
Current { Collection	:	1,15 733	1,25,582	1.25,250	1,34,267	1,40,478	1,25,802	1,66,667	1,86,888	1,91,090	1,93,449	2,02,603
Road and Public Works Cesses-												
Number	:	3,842	4,722	4,248	4,265	3,823			Not available.	ilable.		
	Rs.	1,53,579	1,61,506	1,62,752	1,63,992	2,03,357	2,03,522	2,06,129	2,15,397	2,14.769	2,13,919	2,12,738
Current { Collection	:	1,45,182	1,51,226	1,46,871	1,57,074	I,88,282	1,88,073	1,91,239	1,93,905	1,85,801	1,93,563	1,97,207
	-	_	-	-								

TABLE XIV.-LAND REVENUE.

(Compiled from the Land Revenue Administration Reports.)

NOAKHALI DISTRICT.

١.												
ON LALIAS	XCISE ARTICLES-RECEIPTS FROM	1900-01.	1901-02.	1903-03.	1903-04.	1904-05.	.1905-06.	1906-07.	1007-08-	1908-09.	1309-10.	1910-11.
	2	m	4	10	¢	۰۰	æ	a	10	=	13	13
		Rs,	Rs.	Rs.	Ra.	R.	Rè	Rs.	Rs.	Rs.	Rs.	Rs.
	TOTAL	21,645	22, 333	22,939	23,592	22,076	25,347	24,174	22,817	24,772	26,017	29,516
** 0	Imported liquors ⁶ 760	092	550	509	652	260	860	608	426	420	520	430
	Country spints	09240		D, 190	77/19	261.9	2,080	6,640	0,586	20019	#07'0	7E0''
	Distillery and license-fees	:		1		11					1	:
	on country spirits. Receints on outstill area	6.280		6.496	L 7.7	6.159	7.086	6.64R	5,888	6-002	6.264	7.342
3	Tari	53	53	01	22	66	56	51	47	48	62	86
чн :	Pachwai	;		1	1			:	:	:	:	;
ç	Optum	5.154		6,973	5,136	4,847	5,808	5.870	5,966	7,183	1.727	148 S
	Lucy	1,907	1,245	2668°T	3,090	2,070	2,234	2,397	2,870	3,464	3,321	4,0%1
9	Hemp drags	9.380		10.674	709.01	70.438	11.247	10.876	10.973	10.682	11.246	11.618
	Duty	2,891		3,765	3,930	3,635	4,033	4,060	4.705	5,388	5,476	5,582
-	License-fees	6,489		6,909	7,067	6,800	7,314	6,816	5,568	5,494	5,770	6,036
	Uanja	9.324		10,617	10,927	10,360	11,215	10,728	10,153	10,747	151,147	2911
	Duty	2,881		3,756	3,912	3,622	4,005	4.038	4,685	5,347	0,409	199,0
	T1/C0086-L665	0.440		1924	¢10''	6,738	1,210	6,69U	0,408	0,350	00010	0.00
	Charas	;		:	:	:	;	:	;	:	:	;
	Anno	:		;	:	ł	:	:	:	:	:	;
	LICERServes	;		:	:	:	:	;	;	:	:	:
	Bhang	20	50	57	20	78	132	145	120	135	202	79
-	That is the second seco	2			81	16	28	51	20	5	1	
	Luceuse-fees	46		\$	53	62	104	126	100	114	22	9
	Majum	:	1	:	:	I	;	:	:	;		;
•	Muscellaneous, including cocaine.	81	32	81	24	13	ISO	121	212	261	121	0.67
	methytated spirit, peer and medicated wives.			-								

* Includes the amount realised from country spirits, paying duty at a higher rate.

TABLE XV.-EXCISE.

(Compiled from the Excise Administration Reports.)

16

TABLE XVI.-STAMPS.

(Compiled from the Statements published with the Annual Stamp Statistics.)

CLASS OF STAMPS.	· STAMPS.		1900-01.	1901-02.	1902-03.	1903-04.	1904-05.	1905-06.	1906-07.	1907-03,	1908-09.	1:09-10.	1910-11.
			03		খা	13	υ		ati	¢	10	11	12
			Rå.	щ.	Rs,	Rs.	Rs.	Rs.	Rs.	Hs.	Rs.	Rs.	**
	TOTAL	:	4,35,569	€.29,929	4.24,274	4.54,351	4,41,695	4,49,654	5.62,535	5,25,062	5,40,398	5.45,879	5.99,541
[udicia.]	I	I	3,45,193	3,44.255	3,32,215	3.56,350	3.42,276	3.49,838	3, 93,065	4,03,625	4,13,728	4,28,625	4,73,710
Nou-judicial	:	I	94,376	95,670	82,059	125'28	611,69	99,766	1,03,570	1,21,437	1.26,670	1,17,254	1,20,831

NOAKHALI DISTRICT.

PARTICULARS.	1900-01.	1901-02.	1902-03.	1903-04.	1904-05.	1905-06.	.70-9061	1907-08.	1908-09.	1909-10.	1910-11.
1	63 	~	4	1/3	ę	2	æ	6	10	F	12
NAME OF ASSESSES	1,213	1,210	1,254	241	365	556	568	597	600	593	651
TOTAL NET COLLECTION R.	s. 25,289	27,141	27,456	20,312	21,269	21,548	22.276	23,138	24,115	24,715	25,137
Part I.			R.	ALC:	100						
Number of assessee	153	146	153	67	22	10	73	64	11	68	122
Net collection Rs.	s. 5,241	5,179	5,011	4,159	4,325	4,236	4,412	4,136	4,617	4,777	4,785
Part 11.			লয								
Number of assessees	I	1	, i		9	THE R	1	Т	1	1	1
Net collection Rs.	s. 97	88	33	30	30	63	52	38	100	45	105
Part III.											
Number of assesses	:	:	;	:	;	:	i	:	;	;	1
Net collection Rs.		7	53	24	'n	15	4	13	8	æ	15
Part IV.					-						
Number of assessees	1,059	1,063	1,100	473	492	485	514	532	528	524	528
Net collection Rs.	s. 21,946	21,871	22,387	16,039	16,909	17,234	17,809	18,951	19,389	19,885	20,232
							-	_			

TABLE XVII.-INCOME-TAX.

(Compiled from the Income-tax Administration Reports.)

18

BOARD.
-DISTRICT
XVIII
TABLE

(Compiled from the Forms appended to the Annual Resolution on the vorking of District Boards.)

1	-	10-0061	20-1061	1902-03.	1903-04.	1304-05.	1905-06.	1906-07.	1907-08.	1908-09.	1909-10.	1910-11.
		64	~	4	5	¢	7	30	л	10	н	ទ
		Has.	Rs.	Rs	Rs.	Bs.	Rs.	Rs.	Rs.	Rs.	Rs	Rs.
Receipts	:	1,40,516	1.50,520	1.73,432	1.33,882	1.83,144	1,95,479	2,20,413	2,30,323	2,57,168	2,22,620	8, 12,046
Land Revenue	:	:	;	:	:	:	1	:	;	:	;	I
:	:	71,240	74,539	21,009	66,290	95,932	1,06,094	59' 483	1,03,059	1,00,464	1,04,143	1.09,706
Interest	:	443	418	299	356	289	247	239	242	274	241	166
Law and Justice	:	:	:	1À	4	Ŧ	1000 H	:	ł	:	ł	;
Police	;	7,216	6,651	7,138	6,765	6,491	5,815	5,695	5,911	6,656	6,543	7,749
l ducation	:	1,442	I,439	2,167	2,360	1,726	1,844	198'5	4,788	5,481	3,030	27,568
Medical	:	2,356	2,429	2,938	3,331	3,546	3,167	3.279	9,983	7,380	7,613	1,709
c and other Minor	Depart-	:	:	:	212	239	313	308	239	229	302	298
	(Juid	1,809	3,559	2,714	4.804	17,261	1,569	1,083	1,118	1,999	444	14,779
Civil Works	:	33,707	22,491	31,483	19,760	28,133	31,481	16,004	21,756	23,538	13,064	36,251
Contribution	ł	13,342	11,621	11,336	20,609	20,834	33,556	45,758	5 8, 5 85	75,464	65,852	:
Debt	:	8,961	27,453	44,090	9, 145	8,593	11,392	42,694	25,642	35,703	21,388	13,820
Stationery and Printing	:	;	;	:	;	:	:	:	;	:	1	:
Railway	;	:	ł	i	:	:	i	ł	;	i	:	:
Irrigation, etc	:	;	:	1	ŧ	:	:	ł	I	:	i	:

NOAKHALI DISTRICT.

19

PARTICULARS.	1900-61.	1901-02.	1902-63.	1903-04.	1904-05.	1905-06.	1906-07.	1907-08.	1908-09+	1909-10.	1910.11.
-	73	~		ο.	ω	1-	x	σι	10	11	71
	Rs.	Rs.	Rs.	В.:	Rs.	Rs.	ä	Rs.	Rs.	B.	Rs.
Expenditure	£¢₹,88,1	1.65,537	1,58,562	1.53,279	1,63,485	2.65,653	2,17,569	1,63,524	2,40,098	2.45.504	2,31,424
ation		5,680	5,765	5,633	6,055	7,246	5.591	5,430	6,149	6,142	6,056 934
:: ::	29,351	605 31,492	40,811	610 41,924	40,887	54,442	62,122	63,759	82,563	76,207	65,144
Forts, etc Medical Scievific and other Minor Depart-		14,261	11,400	14.645	11,921	16,996	18,311	20,563	19.630	23,718	23,229
ments. Euperannuation Allowances and	i	586	626	445	393	808	308	812	108	887	3,759
i i Se	342	892 427	621	446 589	619 2,592	340 1.480	488	434 5,631	283 6,169	291 6,110	368 584
Torks	78,569		86.374	73.721	76.957	1,20,537	98.832	69,639	09,290	1,12,204	96,799
	2,553	3,060	37, 580	956 12.141	934 23,003	1,341	24,791	16,721	23,045	17,263	26,965
rire	2,399	2.310	2,130		:::	; ;	::	: :	: 1	::	::
	;	;	:	:	ł	;	1	:	1	1	:
Kileage of roads under maintenance	Miles.	Miles.	Miles.	Hiles.	Mater.	Miles.	Miles.	Miles,	Hiles.	Miller.	Miles.
Metalled Unmetalled	90 8 80 8 80 8	376 376	363 363	8 8 8 8 8 8	3 62 362	; ;	::	::	::	! :	11

TABLE XVIII.—DISTRICT BOARD—concluded.

annended to the Annual Resolution on the working of District Boards.) (Compiled from the Forms

20

	A verage for the decade 1901-02	14	Ra.	12,156°6	ł			al.	2	311
								Total.		
<i>jal.</i>)	11-0161	13	Rs.	106,61	_		NUMBER OF CONSTABLES.	Mounted.	12	1
in Beng	1903-10.	12	R.S.	12,200			B OF CO			
alities	1908-09.	=	Rs.	10,871	911.		NUMBE	Water.	=	I
Municij		10	Rd.	12,498	I NI			Foot	10	243
rking of	1906-07, 1907-08.	 с	Bs. 13 003	12,316	TABLE XXSANCTIONED STRENGTH OF POLICE IN 1911.	(<i>П</i>	STABLES.	Mounted.	6	ł
on the wo	1905-06.	80	R. 979	13,791	H OF	(computed from the Poince Report, Statement " D.)	NUMBER OF HEAD CONSTABLES.	Water.	an	I
olution .	1203-04. 1204-05.	*	BS. 19.541	11,595	RENGT	Keport,	UMBER OF	Fuot.	2	98
mal Res	1203-04.	φ	Rs. 12 044	11,694	D STI	L'olace	<u></u>			
the Am	1902-03.	LA LA	Rs. 11.237	10,409	TIONE	om the		Sergeauta.	φ	I
ended to	1901-02.	·	Bs.	10,165	-SANC	puea Jr		Sub- Inspectors.	Ŀa.	80 64
orms app	1900-01.	m	B.s. 11.090	10,532	-XX	E 0.0	- 4	Inspectors.		ara
e Fo	pt ture.		I	ire	ILE		NUMBER OF-			
l from th	Receipt aud expenditure.		Receipt	Erpenditure	TAE		NCMI	Deputy Superintend- ents,	~	-
(Compiled from the Forms appended to the Annual Resolution on the working of Municipalities in Bengal.)	MAME OF MUNICIPALITY.	-		:				Assistant Superintend- ents.	¢4	f
	MAME OF M			Noakhali				Saperintend-	1	

TABLE XIX.--MUNICIPALITIES.

NOAKHALI DISTRICT.

			°C)	mpiled	(Compiled from information supplied by the District Officer.)	formation	lddus 1	ied by	the Distr	rict Offic	er.)				
Name of Thana.		Name of Police-station in each Thaua.	ne of Police-statio in each Thaua.		Number of Chaukidars	Number of Dafadars,	jo y	Name of Thana.	Figus.	Name in	Name of Police-station in each Thana.		Number of Chaukidars,		Number of Datadars.
1	-		64		~	4		-			61		æ		4
Noakhali or Sudharam		Sudharam Companygauj	::	 1 1	217 89	49 69 69		Ramganj	3		1	:	185		18
Sandip	ಕ್ರಾರ್ ಕ್ರ ಕ್ರಾರ್ ಕ್ರಾರ್ ಕ್ರಾರ್ ಕ್ರ ಕ್ರಾರ್ ಕ್ರಾರ್ ಕ್ರಾರ್ ಕ್ರಾರ್ ಕ್ರಾರ್ ಕ್ರಾರ್ ಕ್ರಾರ್ ಕ್ರಾರ್ ಕ್ರ ಕ್ರ ಕ್ರ ಕ್ರ ಕ್ರ ಕ್ರ ಕ್ರ ಕ್ರ ಕ್ರ ಕ	Sandip Char Siddi	::	11	154 29	35 20	di	Degamgan]			: : 3	11	2 2 2 2 2 2 3 2 3 2 3 3 3 3 3 3 3 3 3 3		7 00 1
Hatiya	<u>не</u> :	Hatiya Ramgati	11	i i	77 39	x 4	Chha	galnaia	1 1 1 1	Fem Chhagal Parashu	naia ram	1 11	304 159 77		19 19 19
Lakhmipur	고려 :	Lakhmipur Raipur	11	11	204 72	8 8				Total	he	riet	1,919		198
	-	4		-	T.	TABLE	XXI	XXIIJAILS.	ILS.						
		ACCOMN	ACCOMMODATION IN 1911.	IN 1911.				DAILA	DAILT AVERAGE NUMBER OF PRISONERS.	S NUMBER	OF PRISO	NERS.			
NAME AND CLASS OF Jail.	OF	TotaL	Male.	Female.	1901.	1902.	1903.	1994.	1905.	1906.	1907.	1308.	.609.	.0161	1911.
-		61	573	*	10	9	1	8	6	10	11	12	13	14	12
Noakhali District Jail Feni Subsidiary Jail	11	103 23	50 B	48 673	148-17 2-59	141°21 1•58	142-95 2-36	147~48 3-00	145-29 3-34	3-39	163-29 6-09	177-60	139-21 3-46	90-82 5-94	100-48 4-92
	~	_	_			-		-	-		-		-		

22

TABLE XXI.-SHOWING THE THANAS AND THE POLICE-STATIONS INCLUDED IN EACH THANA

TABLE XXIII.-EDUCATION (NUMBER AND PROPORTION OF LITERATES).

(Compiled from the Labulation Register to Census Imperial Table VIII of 1911.)

.

40 E	zi	Female	20	61 ÷1	4 1	1 .2	ب و ب	u ţi	1 1.	- 		- 57
PERCKNI AGE	LITERATES		61	2 <u>3</u> %	8, x	26		22	16 6	20	81.0	18
PERC	51 J	Total. Male.	ЗК	15	ð 4	44	ů.4	69 18	თო	Ц. С.	თაი	0] es
ER OF		Female.	17	25	81	φ. φ	m –	<u>ب</u> ك ت	:	::	64 AS	;
TOTAL NUMBER OF LITERATES IN	ENGLISH	Male.	16	3,936 1,546	1,051 452	446	1,113	454	152 84	9 63 9	241 186	395 835 835
TOTA		Total.	15	3,969 1,867	1,071	449	1,116	459	152 87	22	243 169	394
	ġ	Female.	14	1,351	351 62	150 10 9	260 89	234	28	41 21	150 95	110 89
	20 AND OVER.	Male.	13	26,127 29,437	3,584 4,545	3,761 4,725	5,589 4,8 3 5	4,102	1,943 2,132	1,140 1,313	2,641	3,368 4,153
	20	Total.	12	\$45,05	3,935	3,911	5,849	4,336	1,997 2,161	1.191	2,791	3.478 4.242
ġ		Female.	11	414 164	111 18	52 19	31	30 30	91 0	a n	51 30 30	4 6 2 2
AGE PERIOD.	15-20.	Male.	10	4.673 4,785	787 817	662 834	959 892	737 884	357 309	182	476 403	528
AG		Total.	đ.	5,087 4,548	835 835	714 853	1,029	822 888 888	373 318	191 149	503 4 33	557
		Female.	ω	786 415	262	381 3	120 55	137 113	44 11	10	76 105	5 - <u>7</u> 5 4 5
	0—15.	Male.	2	6.454 4.721	987 671	740 729	1.787 808	1,118 1,002	321 212	179 116	735 657	587 526
		Total.	÷	7,240	1,249 703	805 768	1,907 863	1,255	365 223	189 117	811 762	659 550
R OF	 %	Female,	 	2,551 1,136	724	267	450	456 266	115	27	25 3 230	226 165
COTAL NUMBER OF	LITERATES.	Male.		37,254	5,358 6,033	5,163 6,288	8.335 6,535	5.957 6,618	2,653	1,501	3,852 4,036	4,468 5.207
TOTA	1	Total.	m	39,805 40,135	6,0%2 6,150	5,430	8,785 6,710	6,413 6,884	2,735	1.561	4,105	4,694 5,372
	Religion.		2	Hindu Musalman	Hindu Musalman	Hiudu	Hiadu	Hindu Musalman	Hindu Musalmen	Hindu Musalman	Hindu	Hindu
	Name of Thana.			DISTRICT TOTAL.	Eudharam { (Noskhali), }	Lakhmi- { pur. {	Begam- ganj.	Ramgauj {	Sandip {	Hatiya {	Chhagal- naia, {	Feni{

NOAKHALI DISTRICT.

S AND SCHOLARS).
NOLTUTI
(NUMBER OF INSTI
-EDUCATION
TABLE XXIV

(Compiled from information supplied by the Deputy Inspector of Schools.)

1909-10. 1910-11.	12 13	1,410 1,387 60,082 62,859	1,292 1,299 56,522 60,273	6 6 1,789 2.121	25 35 3,373 5,077	28 24 2,128 1,831	126 120 7,861 7,594	1,078 1,090 39,943 42,038	2 40 41	8 1,117 1,269	15 15 271 282
1908-09.	II	1,518 62,414	1.338 67,717	5 1,333	29 3,605	2,258	133 8,523	1,124	8 ⁰ 4	513	14 243
1907-08.	10	1,575 59,759	1.320	5 1,093	30 3,507	27277	152	1.084	89 Q	59 3	15 284
1906-07.	3	1.63£ 54,490	₹5,652	5 1,081	27 2,699	28	154 8,213	1,047 30,638	5.6	6 480	14 259
1905-06.	80	1,744	1.305 43,231	1,004	2,359	29 2,163	157 7,826	1,052 28,505	61 Q	15 364	350 350
1204-05.	t-	1,667 51.181	1,291 41,628	5 1,033	19 1,744	31 2,373	163	1.056 28,045	200 200	3	228
1903-04.	9	1,773 53,636	1,440 45,699	1,127	19 1,749	30 2,095	165 7.491	1,211 32,317	39.2	1 157	124
1902-03.	<u>م</u>	1.668	1,230	5 1,196	18 1.456	32 1,915	159 7,1 9 3	1,064 28,499	이호	1 123	171
1901-02.	4	1,573	1,168 35,696	5 1,242	17 1,331	33 1,886	143 6.046	967 24,893	::	1 130	68 2
1900-01	m	1,588 41,324	1,141 33,275	4	16 1,174	35 1,727	129 5 ,3 93	955 23,885	::	11	5 2
		11	11	: :	: :	11	11	11	11	11	::
× of−	63	11	::	::	::	::	: :	::	::	: :	::
Number of		Institutions Pupils	lnstitutious Pupils	Institutions Pupils	l stitutions Pupils	I nstitutions Pupils	Institutions Pupils	lnstitutions Pupils	Institutions Pupi's	Institutious Pupils	Institutions Pupils
				1							
CLASS OF INSTITUTION.	1	GRAND TOTAL	Total Public Institutions	High English School	Middle English Schools	Middle Vernacular Schools	Upper Primary Schools	Lower Primary Schools	Guru-Training Schools	Madrasas	Other Schools

88 2,583,2	31 1,070	36.1	56 1,482	::	53-3	11-3	41,374	31-0	
3,560	30 1,120	8 B	2,345 2,345	::	L.29	13-1	40,543	e. E	
180 4,657	44 1,487	11	135 3,098	1 112	90-2	12.4	42,380	ې ۲۳	
255 6,344	61 2.025	::	194 4,359	::	60.7	e1 Ø	40,672	5] 53	
351 8.638	93 2,951	301	257 5,867	::	1.19	2.9	36,797		
436 11.631	84 3,319	::	352 8,312		6.15	4.3 4	37,169	8,8	
376 3.553	94 3,664	::	282 5,899	(5415	ş.ş	33,722	36.6	
333 8,537	3,232	::	255 5,305	11	5.95	0.9	35,356	fr 61	-
375 8,903	85 2,926	;;	293 5,974	11	\$2.9	0. ₩	32,632	25-1	~
405 9.056	78 2,542	::	327 6,514		45°8	() 10	26,988	20-7	-
447 8,549	71 2,121	11	376 6.428	::	40.8	т. сі	18,990	14-6	~
11	1:	::	11	::					-
::	::	::	: :	::					1
Institutions Pupils	lnstitutious 	Institutions Pupils	lustitutions Pupils	Institutions Pupils				:	
		Ţ		to the {	male	s to oing	:	pupils going	-
tions	:	ŧ	: •	ming to Is.	Percentage of male scholars to male population of school-going age.	Percentage of female scholars to female ropulation of school-going age.	Number of Muhammadan pupils		
Instal	:	ł	uo us	confor andary	le scho bool-g	emale on of	amada	uhamn us of	
rivate	:	:	he kor	ols not nta) st	of mai n of se	of fe puinti	Muhar	of Mi Imadai	
Total Private Institutions	Advanced	Flementary	Teaching the Koran only	Other schools not conforming departmental standards.	entage sulatio	entage nale po Sa	ber of :	Percentage of Multammadan to Multammadans of schoo age.	
T	Adra	Flem	Teac	Othe dep	Perce	Percen fema age.	Num	Percen to M age,	

NOAKHALI DISTRICT.

EDUCATION (PUBLIC INSTITUTIONS AND SCHOLARS IN 1910-111).	
TABLE XXVEDUCATION	

(Compiled from information supplied by the Deputy Inspector of Schools.)

			UNDER THE	MANAGEMI OR LOCAL	UNDER THE MANAGEMENT OF GOVERNMENT OR LOCAL BUDIES.	RNMENT	UNDE	R PRIVATE	UNDER PRIVATE MANAGEMENT.	NT.
CLASS OF LYSTITUTION.	TOTAL	ΔI.	MANAGED BY GOVERN- MENT.	GOVERN-	MANAGED BY MUNI- CIPAL AND DISTRICT BOARDS.	BY MUNI- DISTRICT 3DS.	AIDED BY GOVERN- MENT OR DISTRICT OR MUNICIPAL BOARDS.	GOVERN- STRICT OR BOARDS.	UNAIDED.	DED,
	Number of institutious,	Number of scholars.	Number of institutions.	Number of scholars.	Number of institutions.	Number of scholars,	Number of institutions.	Number of scholars.	Number of institutions,	Number of scholars.
	G1	m 	4 4	13	ų	7	æ	6	10	11
TOTAL .		60,263	् जयन	637	16	6,035	1,113	49,265	86	4,322
High English Schools	°	2,121)	254	3	ŀ	93	328	61	929
i	35	5,077	÷	:	60	324	35	3.828	4	926
Middle Vernacular Schools	24	1.821	H	611	:	:	20	1,366	ŝ	335
Upper Primary Schools	120	7,594	54	06	:	i	117	7,457	T	47
ł	1,090	42,038	ť	133	88	117.3	933	34,219	66	1,975
:	47	41	c71	41	i	:	1	:	÷	:
Madrasas	-	1,289	:	:	:	:	7	1,289	ŧ	:
Other Schools		282	:	i	:	i	30	172	2	110
		_							•	

26

-DISPENSARIES.
XVI.
BLE X
TAE

(Compiled from the Statement published with the Report on Charitable Dispensaries.)

	1					LNCOME	INCOME IN 1911.			Evnendi.	TOTAL NI PATI	TOTAL NUMBER OF PATIENTS.	DAILY AVERAU PATIENTS.	DAILT AVERAGE OF PATIENTS.
NAME OF DISPESSARY.	ARY.	Class.	Number of beds.	Municipal grants.	District Board grants,	Govern- ment grants,	Private subscrip- tions.	Other sources.	Total.	ture in 1911.	la-door.	Out-door.	lu-door.	Out-door.
1		8	63	-	13	¢	-	æ	æ	10	11	13	13	14
Noakhall	:	III	27	R3, 646	Rs. 3,000	Rs. 3,200	Rs. 591	R3. 498	Rs. 7.935	Rs. 11,271	424	31,856	19-35	149-33
Hatiy	1	111	;	:	616	40	312	50	1,018	1,138	ł	15,521	:	58-41
Begamganj	;	m	;	:	807	47	110	69	1.033	0 86	;	21,905	:	78-74
Ramganj	:	III	:	:	715	15	100	:	830	831	;	11,327	:	32-25
Bose's Håt	ł	ш	:	;	011	151	III	29	1,061	1,065	÷	31,421	:	105-87
Phulghazi 🚥	;	п	:	;	652	82 82	138	60	851	850	!	12,002	;	41.41
Lakhmipur	:	Ш	:	;	1,575	563	457	42	2.427	3,042	:	22,385	:	83-27
Chhagalnaia	;	ш	:	;	815	6	195	37	1,056	1,009	1	12,015	:	40-42
Raipur	:	111	:	:	658	12	205	18	926	945	:	16,005	ł	54.61
Nanda Bhuiya	i	III	1	;	475	264	143	5	884	998	:	10,636	:	\$6.93
Ramgati	:	111	;	:	539	260	268	21	1,088	992	I	12,770	:	46-51
Feat	;	AI	3 0	:	600	5,506	536	33	6,675	6,216	46	22,330	79.1	74-02
Harispur (Sandip)	:	ΔI	:	1	1,182	1,482	236	41	2,941	1,245	:	15,386	;	46-32
			NoTE.	NOTEThe total intome shown in column "9" excludes the balance of the previous year	om e shown	in co.umn		s the balanc	e of the pre	vious year				

NOAKHALI DISTRICT.

		(Con	piled from	n the Stat	(Compiled from the Statements published with the Vaccination Returns.)	lished with	the Vacc	ination Re	turns.)			
Particulars.		1900-01.	1901-02.	1902-03.	1903-04.	1804-05.	1905-06.	1906-07.	1907-08.	1908-09.	1909-10.	1910-11
I		24	m 			υ	2	~~~~~~~~~~~~~~~~~~~~~~~~~~~~~~~~~~~~~~~	a	10	11	13
Successful vaccinations	:	38,694	51,950	32,541	36,679	56,214	67,085	61,517	67,028	62,643	54.87 1	58,904
", re-vaccinations	:	22	34	I	;	15	214	275	83	473	489	36
Number of successful vaccinations per 1,000 of the population.	vaccinations on.	35.88	45-79	39.82	32-31	49-53	¥6.85	53-38	58-76	61.93	48.48	13-19
			TABI	E XX	TABLE XXVIIIRAILWAY STATIONS.	RAILWA	Y STAT	JONS.		-		
Name of Railway	Name of	Name of Railway	DISTAN	DISTANCE OF BACH STATION BY BAIL.	NOLTATION	Name of Railway	ailway	Name o	Name of Railway	DISTAN	DISTANCE OF EACH STATION BY RAIL.	STATION
Line.	Sta B	Station.	Miles.	114 	From	Lip	4	ซื่	Station.	Miles	Fro	Prom
Assum-Fongal Ratiway, Fajipur Main Line. Feniway - Feni	Fajihur Feni	: :	8 4 92	Chittagong. Ditto.		Assam-Bengal Railway, Noakhali Branch (ftom Noakhali)concid.		Chaumohani Bajra	: :		Chittagong	Chittagong vid Laksam. Ditto.
Assam-Bengal Raliway. Noakhali Branch (irom Noakhali).	Noakhali Harioarayanpur	÷	56 <u>1</u>	Chittagon Di	Chittagong viz Laksam. Dicto.			Sonaimuri	:	\$ 6 6 	Ditto	to.
-												

TABLE XXVII.-VACCINATION.

r-

28

PART I.-TRLEGRAPH OFFICES.

TABLE XXIX.-TELEGRAPH AND POST OFFICES.

Name of office.	Name of office.	Name of office.	Name of office.	Name of office.	Narae of office.	Name of office.	Name of office.
Banchhanagar	C.naumonauí.	Fazilpur.	Feui.	Noakhall.			
			स्वम				
			PART IIPost Offices.	DST OFFICES.	20		
NOAKHALI.	Basurhat.	Gopalpur.	Chhagalnaya.	Subhapur,	Nalchera.	Pukurdia.	Malt Bhanga.
Barabazar.	Kazirhat.	Maijdi.	Amjadhat.	Feni.	Khaira.	Raipura	Musapur.
Hari Narayaupur.	Shouagazi.	Rajganj.	Dattapara.	Dagan Bhuya.	Lemuabazar.	Ramganj.	Shonaimuri,
Kalitarabazar.	Chaumohani.	Samirmunshirhat.	Dewanjibari.	Fulgazi.	Lakhmipur.	Pania:a.	Chatkhil.
Nandabhuya's hat.	Amishapara.	Shenbagh.	Klulpara.	Munshirhat.	Bhavanigan j.	Tappara.	Naodona.
Narattampur.	Begamzauj.	Shetubhanga.	Nandigram.	Pashuram.	Charbangshi.	Sandvip.	Panchganw.
Ramgatirhat.	Chandragauj.	Chaprashirhat.	Fazilpur.	Hatiya.	Dalal-Bazar.	Amagulia	She hapur.
Shanta-Shita.	Chengarali.	Bamuiya.	Maharajganj.	Char Mir Moham- med Ali.	Farashganj.	Bauria.	
		-	: 			_	

NOAKHALI DISTRICT.




TABLE XXX.-ROADS AND BUNGALOWS.

30

					Inspection bungalowtwo rooms. Ditto	Ditto dicto.		luspection bungalortwo rooms.		Icspection bungalowtwo sets of rooms.	Inspection bungalow—two rooms. Resc-bouæ batched building. Iuspection bungalow—two rooms.	
						:		i		÷	:::	
					At Dagan Bhuyan ou 17th mile At Ramdi on 10th mile	At Mushir hat on the 10th mix		At Begamganj on 10th mile	A STATE	At Ohagalnaya	At Sonagazi Chaprasi's hât At Chaprasi's hât ou 10th mile At Companyganj ou 14th mile	
	66	-	I	-	â	-44	4	Ģ	1	61	0	-
0	•	9	o	0	22	11		90	4	•	11	-
									1			
Bruce's Tank road From Tsikoli road to Bhowaniganj road at the junction with fakirtoia road.	Cutcherry road From Jail road to Kalitara road	Thans road From Taitoli road to Gutcherry road	Registry office road From Outcherry read to Muasif's road	Mohendraghona road From Taltoh road to Mohendraghona	Front road From Kalitara road to Feni Subdivision, Ohttagong Trunk road,	Bhowanigauj road From Bruce's Tauk road to Bhowanigani khal.	: Sbahebghata toad From School road to Shahebghata ferry	Begamzanj road From Taltoli road to Begamgunj	Char Uria road From Dewanpara road to Slookchar	Ghbagalnaya road From Chittagobg Trunk road to Chnagal- naya.	Cittagoug road Prom Kauanunshi on 6th mile on Feui road to Laigauj ferry, on Big Feui river	Dewangani road From Pauchysechia on Fani road to Dewan- aujon Chitosgoug Trunk road
	;	i	:	:	;	:	:	:	:	;	;	;
:	:	ł	:	1	:	÷	i	:	÷	:	ł	ł
:	:	:	:	:	IA & IIA	IA & IIA	IA & IIA	IA & IIA	VII % FI	14 & IIA	i	:
T	IA	ΙV	IA	IA.	IA &	IA &	14 &	١Å	14 S	I∆ &	IIA	I.A
4	φ.	ь.	œ	сэ	10	H	3	13	14	15	9	11

DÅR OR INSPECTION BUNGALOW.	Remarks,	υ			 Inspection bungalowtwo rooms.						Inspection bungalowtwo rooms.	Jijtho dit io. Diteo dicto.
or In												1 10th
DÂK	Where situated.	10	ILL.—DISTRICT BOARD ROAD3—continued.	All and a second	At Ramgauj		A A A A A A A A A A A A A A A A A A A				At Hatia on the 7th mile	Ac Harischur At Nauda Bhuyan's hât ou 10th mile.
	miles).		OARD	ri o	0	ى	4	0	4	ц	ę	63
	Length (in miles).	4	ISTRICT B	Miles. 3	10	00	5	er (0	en		13
[]			[[]-]]		1		thal	Bibi	:	:	;	
	Name of Koad.	P2		Dalalbazar road From Lashnipur to Ialal bazar	Ramganj road From Dalalbazar road to Ramganj	Bairagitola road From Dewappara to Kishorganj road	fehakhali road From Shahebghata road to Iehakhali khal	Barooo Bibi road From Feui rwad, 3rd mile, to Banoo Bibi on the bank of Banui river.	Race-course road From Gopi Munshi road to Feni road	Begamgaui-Dagan Bhuyan road From Beganigaaj to Dagan Bhuyan	Hatia road From Kalaya river to Nalchira	Saudip road From Saudip thana to Bamui river -
				:	:		-	ł	-	:	ł	:
Ē	- 1838.	C3		IIA	IIA	IA & 11A	¥II	IIA	IIA	, 11A	IIA	1 II A
.6вот	10.0 ^N			<u></u>	ŝ	27 27	63	2	53	23	25 -]	 9

ABLE XXX.-ROADS AND BUNGALOWS-continued.


 $\mathbf{32}$

Ditto ditto. Ditto ditto.	Ditto ditto.										Inspection bungalowtwo rooms.
: :	:									•	;
:	:										
I	:			-	SE	E.	~				ðth mil
: 1	:			G		$\simeq l_{e}^{2}$	B				ra on l
At Fulganj	At Bose's hât			Sund			ð.				At Guptachara on 6th mile
t	64	1	•	-	G1	٥	51	0	67	63	0
13	63	63	84	°	61	81	Ð	67	0	0	2
Pasuram road- From Rauer liaton Cuhagainaya road to Fasuram.	Rooe's hật road Prom Feui road to Bose's hất	Gulakha'i road From Cuittagong road to Gullakhali village.	Kishorgani road Prom Bhowaniganj road to Ichakhah road.	Gachitoli road From Guptachara road to river bank south of Gachtoli hât.	Circuiar road From Feui road to Shaliebghata road	Badu Kluas Cutcherry road From Sandin road at Nanda Bhuyan's hât to Khas Cutcherry at Badu.	Fazilpore road From 106th mile of Chittagong Trunk road to Fazibur railway station.	Dudmukha road From Bose's liât to Feni road	Ghoshbag road From Frui road on 7th mile to Chittagoug road on 7th mile.	Kala Munshi road From Feui 10ad on 7th mile to Chittagong road on 7th mile.	Guptaciara road Fiou Sautip road to Guptachara khal at Magdhara.
;	:	1	;	:	;	:	:	:	1	:	:
÷	ł	:	:	:	:	:	:	;	:	;	÷
VII	¥II	YII	ША	IIA	VII	чи	¥11	II A	IIA	[[B	A
1. 81	88	්) (M	0 2	31	32	33	31	10	36	37	ŝ

DÅK OR INSPECTION BUNGALOW.	Remarks,	20		Inspection bungalo 7two rooms.	Ditto dicto.			Rest-house-two rooms.	Ditto with one room-bricknogged walls. Pucca floor and asbestos roofing.	н	
R Lys				i	:			;	;	;	
DÅK 0				I	:			ł	:	:	
	Where situated.			~ E	127	~		ł	÷	÷	
	ere sit	цэ	ned.		-1		3	Ъât	anj	:	
}	Wh		contin	shmip	ar.	88		adi's	ndra <i>g</i>	30 80	
]			ADS	At Lavshmipur	At Raipur	Ø.		At Amjadi's hât	At Ohandraganj	At Senbag	
<u> </u>	 		D BO	77214	4	Į					
 -	miles		SOAR.	1 en	4	÷	4	4	н	en	0
	Leogth (ia miles).	4	IIIDISTRICT BOARD BOADS-continued.	. Miles.	~	æ	-	13	18	0 4	80
1			Id-j	to the second	ন বা	वते:	lria	ł	;	đto	par
			E	kshmipur road rom Bhowariganj road on 19th mile to Lakshmipur.	:	F	har C	ad	:	ti L	ttapara road rom 21st mile Begamgauj-Lakshmipar road to Shahapur.
				13th	par	l Bi	5 5	am ro	úpur	lhuya	uj-Lel
	Name of Road.		ļ	ad or	ipur road rom Dalalbazar road to Raipur	atir kl	road	otain Leak's road rom Chhagalnaya to Pesuram road	şamça nj-Lakstımipur road rom Begangunj to Lakstımipur	gan E	a mga
	me of	m		- 10 10	road	to R.	i ju	va to	mipur j to Lı	j Daş	o Beg
	A N		ļ	road- aniga par.	bazar	n z an	d wanig	k's roe galna	Lakshi mgun	togau 3.	mil badari
			l	sshmipur road rom Bhowanigan Lakshmipur,	.road Dalal	a road Begu	Bho Bho	ptain Leak's road rom Chhagalnaya t	ganj-J Bega	bag road rom Began to Senbag.	ttapara road rom 21st mil road to Shahaj
1			1	Lakshr From Lai	Raipur Prom	Comilla road From Begamganj to Ratir khal	Rozbalia road From Bhowaniganj road to Char Uria road.	Japtai From	Begam From	Senbag road From Begamganj Dagan Bhuyan roadto to Senbag.	Dattap Prom roa
-							:	;	:	:	:
1	ś			I	1	÷	i	÷	:	÷	:
	ð	61		IA & IIA	1	:	1	÷	:	I	1
					IIA	IIB	IIB	E II	IIB	1	8
.b.ao	1 30 .0 N	-		ិទ	1 0	41	42	4}	44	45	46

TABLE XXX.-ROADS AND BUNGALOWS-continued.

34



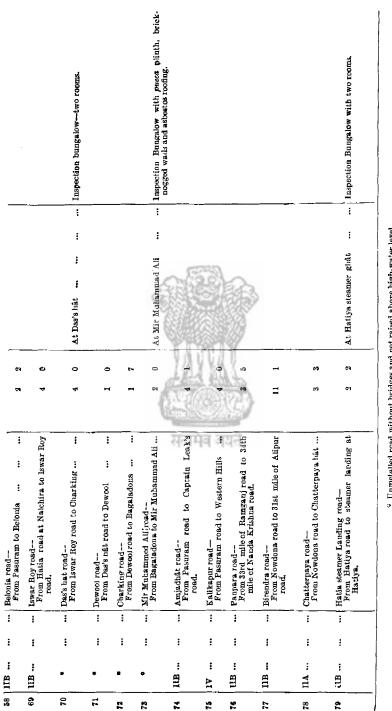
от.	Remarks.	8		y⊶two rooms.							
DÅK OR INSPECTION BUNGALOW.				Inspection bungalow-two rooms.							
DÂK OF	Where situated.	ŝ	DScontinued.	Ab Sonaimari 🗤 🚥		A					
T onorh (in miles)	(sorther al) the Short	4	IIIDISTRICT BOARD ROADS-continued.	Miles. F. 5 1 A	0 0	5 0	ф го	6	en m	1 0	
V. was of Doug	TITLE OF TOMO	œ	NG-,III	Nowdona road From Bozra to Nowdona Khal	Lakhipur Junction road From 22nd mik of Lakhipur road to 27th miles of Begangavj-Lakhipur road,	Alipore road From Shahapur Rajarbât to Ramganj bridge, on Sonapur village road.	Chandraganj road From Chayani to Chandraganj	Satal Khal road From Sandip road to river bank	Rajapur road From 24th mile of Feni road to Rajapur- hât.	Munsif's Court road From Sarvdip road near Dispensary to Saudip road near post-office,	
Close		8		:	:	: :	:	:	;	:	
Ê	5			;	÷	9	\$	÷	;	÷	

TABLE XXX.-ROADS AND BUNGALOWS-continued.

36

STATISTICAL TABLES.

.

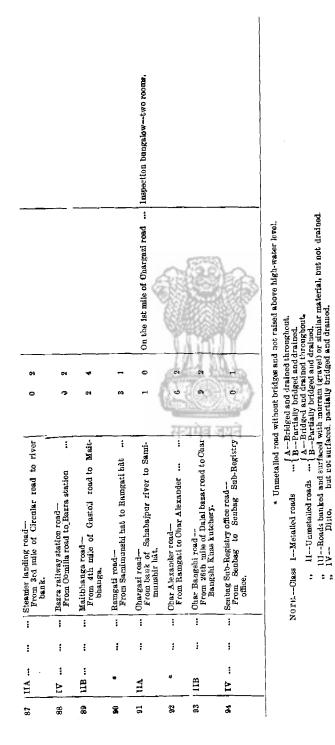


Unmetalled road without bridges and not raised above high-water level.

DÂK OR INSPECTION BUNGALOW.	Remarka.	\$									
Dâk or Insped	Where situated.		DS—conciuded.	All and a second			A COLOR	>			
Tanath (in miles)		4	IIIDISTRICT BOARD ROADS-concluded.	Miles, F.	0 4	0 R		0	3	60 M	
Varme of Reed		m	111.—DfS1		Artamutoy's guar road	Santoshpur road From 6th mile Audrakhali road to Santosh pur.	Char Lakhi road- Ramgati hât to Hatiya road	Oremation ground road- From the end of Kalitara road to crema- tion ground.	Sarsadi road- From C. T. road \$5th mile to Elahiganj	Raitway Embankment road From Noskhall raitway station to Shaheb- ghata river bank.	Peary Lairoad- From 32nd mile Raipur road to Syasta- nagar.
		64			1	•	:	:	1	•	1
	N 0.0	1			: 9 20	81 IIB	\$3 IV	88 11B	84 11B	85 IIA	86 11A

TABLE XXX.—ROADS AND BUNGALOWS—concluded.

38



[Blank.]

TABLE XXXI.—FACTORIES, MINES, ETC.

	!			NA	NAME OF THANA.	·YK			18911 11981	
H	ТНАИА.	.கட்கமரத்தகர் பிருதுக்கு பிரு	Fout.	.вұңға.	Lakhmipur,	.i(adhaoN	.(1.182aasA	.gibns2	Distance from the est raliway or sto station.	Name of nearest steamer or railway station.
	1	67	 1 m		29	ю	N.	80	æ	10
Begamganj				48 G 2	· · · · · · · · · · · · · · · · · · ·	:00 69	i. 1 - 21 1 - 21	99 a 17 9	::	Овационалі (АВ. R).),
galnaia	h roll		1		Began ; 75 g	104	umlen I 👌 🖉	3323		Feni (AB. Ry.).
Feni	Be Steamer			8 19 ⁸⁸		122	-	3.3 ~ 5		Feui (AB. Ry.).
•					5 <u>.</u> 8	1	 	: ³⁸	::**	Hatiya (S.S.).
Morthold .	By steamer		::	::		22		27 % 66	²	Chaumohani (AB. Ry.).
	By steamer				:::	:::			ı" ı	Noakhali (AB. By.)
Kamganj Sandip	••••••••••••••••••••••••••••••••••••••		; ;		111	:::		nialsa 11.25	12 12	Sonaimuri (ÅB. Ry.). Samijn (S. S.)
	-								; 	

TABLE XXXII.-POLYMETRICAL TABLE OF DISTANCES.

40